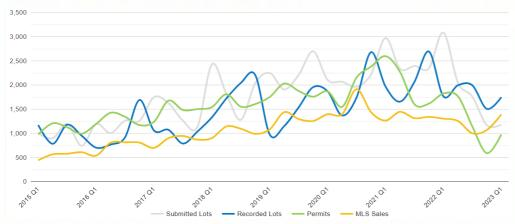
The Land Data You Need. Anywhere. Anytime.

2023 Q1

#### RESIDENTIAL NEW CONSTRUCTION

Approved Lots, Recorded Lots, Permits, & MLS Sales\*



\*MLS Sales data: http://publicstats.intermountainmls.com/static/staticreports.aspx

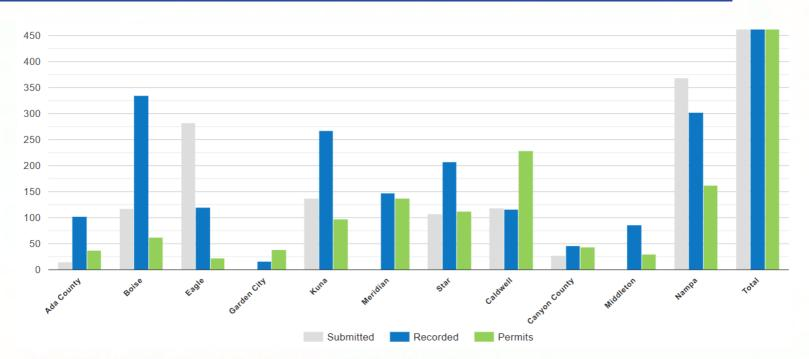
# ADA COUNTY RESIDENTIAL STATISTICS

- 662 Submitted Final Plat Lots
- 1,197 Recorded Subdivision Lots
- 511 Building Permits
- 136 Recorded Surveys
- 6,982 Vacant Lots

# CANYON COUNTY RESIDENTIAL STATISTICS

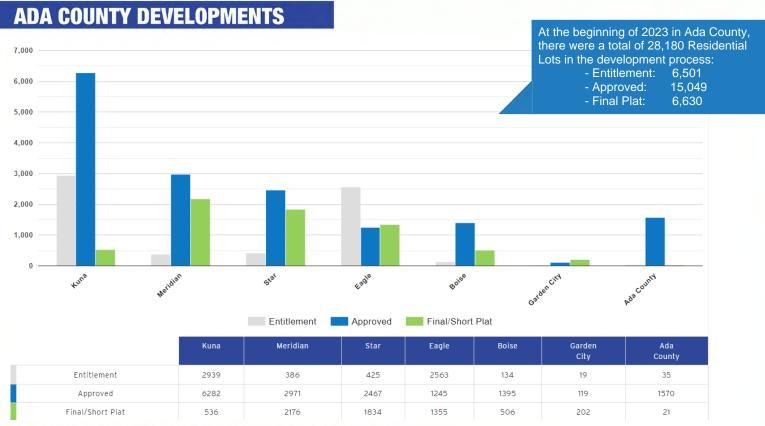
- 515 Submitted Final Plat Lots
- 551 Recorded Subdivision Lots
- 466 Building Permits
- 102 Recorded Surveys
- 3,484 Vacant Lots

#### 2023, Q1 RESIDENTIAL LOTS - SUBMITTED VS. RECORDED VS. PERMITS

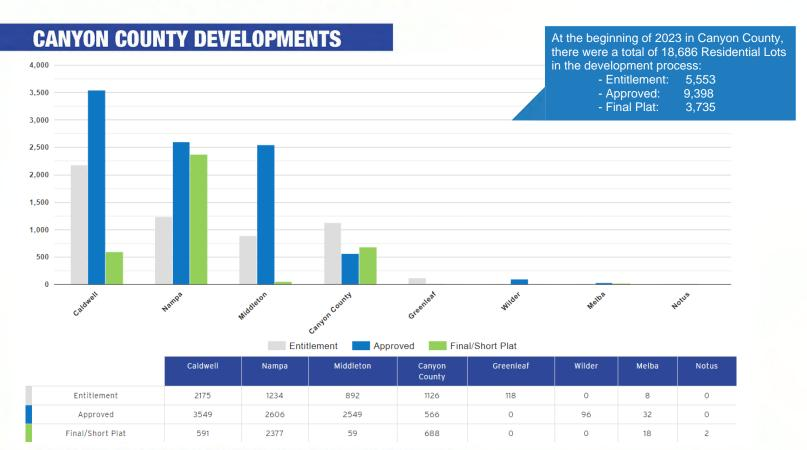


Submitted Lots data may be delayed depending on each agency's reporting process.

### **landproDATA**



Submitted Lots data may be delayed depending on each agency's reporting process.



Submitted Lots data may be delayed depending on each agency's reporting process.

### **2023 TOP BUILDERS**

Ada

	_	-	٠.	_	-
ι.	а	n	V	( )	П

Builder - New Residential	Permits
Corey Barton Homes, Inc.	144
Hayden Homes Idaho, LLC	47
Hatch Design Architecture, PLLC	35
Hubble Homes, LLC	21
Hunter Homes, Inc.	20
Toll Bros., Inc.	15
Alturas Homes, LLC	15
Tresidio Corporation	14
Richmond American Homes of Idaho, Inc.	14
Venta Homes Inc.	13
Others	173
Total	511

Builder - New Residential	Permits
Corey Barton Homes, Inc.	174
Hubble Homes, LLC	66
Hayden Homes Idaho, LLC	58
Lennar Homes of Idaho, LLC	50
Toll Bros., Inc.	16
Richmond American Homes of Idaho, Inc.	13
Sunrise Homes	8
SandRock Development	6
Wolf Building Company LLC	2
Venta Homes Inc.	2
Others	71
Total	466

### **2023 TOP ENGINEERS**

Ada

Engineer Firm	Lots	Lots
	(Residential)	(Total)
J-U-B Engineers, Inc.	260	306
KM Engineering, LLP	209	246
Bailey Engineering, Inc.	195	228
Civil Site Works LLC	131	160
David Evans and Associates, Inc.	84	98
Land Group, Inc. (The)	60	71
Engineering Solutions, LLP	54	67
Civil Survey Consultants, Inc.	53	56
RiveRidge Engineering Company	50	53
Leavitt & Associates Engineers, Inc.	39	42
Others	62	67

Canyon

Engineer Firm	Lots	Lots
	(Residential)	(Total)
Bailey Engineering, Inc.	139	150
Centurion Engineers Inc.	83	91
Erickson-Civil, Inc.	64	69
KM Engineering, LLP	55	60
David Evans and Associates, Inc.	37	40
ESE Consultants, Inc.	36	49
CK Engineering, PC	33	43
Ardurra Group, Inc. (formerly T-O Engineers, Inc.)	29	37
Aspen Engineers	29	32
Forsgren Associates, Inc.	15	17
Others	31	36
Total	551	624

### 2023 TOP SURVEYOR FIRMS

1394

Ada

Total

Surveyor Firm	Lots	Lots
	(Residential)	(Total)
Idaho Survey Group, LLC	271	312
KM Engineering, LLP	193	228
J-U-B Engineers, Inc.	176	214
Sawtooth Land Surveying, LLC	155	190
Compass Land Surveying, PLLC	83	91
Land Solutions, Land Surveying and Consulting,	62	76
PC		
Land Group, Inc. (The)	60	71
Civil Survey Consultants, Inc.	53	56
Accurate Surveying & Mapping, P.C.	50	53
David Evans and Associates, Inc.	39	44
Others	55	59
Total	1197	1394

Canyon

Surveyor Firm	Lots	Lots
	(Residential)	(Total)
Idaho Survey Group, LLC	236	262
Centurion Engineers Inc.	83	91
Compass Land Surveying, PLLC	70	78
KM Engineering, LLP	55	60
Land Solutions, Land Surveying and Consulting,	36	49
PC		
Ardurra Group, Inc. (formerly T-O Engineers, Inc.)	29	37
Forsgren Associates, Inc.	15	17
David Evans and Associates, Inc.	14	17
Eagle Land Surveying, LLC	10	10
Timberline Surveying PLLC	2	2
Others	1	1
Total	551	624

### A CRITICAL TOOL FOR EVERY FIELD. EVERY ROLE.

FEATURED landproDATA LAYERS: Preliminary Plats, Subdivisions, Wells Building Permits, Surveys, Zoning, Sewer Master Plans, Comp Plans Flood Hazard Areas, Traffic Counts

#### **ENGINEERS & PLANNERS**

- · Access 200+ layers of information
- Export line data to AutoCAD™ or Google Earth™
- · Import custom SHP or SDF data into a map session
- Communicate submittals to colleagues
- Manage project files and receive notice of related events
- Collaborate using map bookmarks and shared uploads

#### **SURVEYORS**

- One-click Survey Report of all surveys and plats around a property
- Export line data to AutoCAD™ or Google Earth™
- Explore topography and terrain of a worksite before leaving the office
- Access data and documents in the field using your customized Dashboard
- Research detailed parcel history and current data

#### **MUNCIPALITY PLANS**

- Use our mapping tools to produce customized professional presentations in less time.
- Receive a snapshot of zoning, obstacles, surrounding developments, boundaries, flood plains, hydro lines and more.
- Search and access data on our interactive customizable map interface.
- Bring reality to your projects with map and aerial imagery.

#### **BUILDERS & DEVELOPERS**

- Track project submittals.
- Coordinate with your engineers, planners, and surveyors.
- · Answer critical questions:
  - What land is available?
  - What new developments are in the pipeline?
  - Where are vacant lots?

#### **REAL ESTATE PROFESSIONALS**

- Search parcels to obtain up-to-date, detailed parcel reports, plat documents, zoning information, nearby schools and assessor valuation history for a piece of property.
- View current and historical MLS Listings for a selected area.
- Print a detailed Property Information Book for listing packages.
- View all owner changes and MLS Listings in a given area.
- Investigate land for future development and identify the owner.
- Identify all vacant lots in the Treasure Valley and who owns them

"landproDATA consolidates all the public data we need into one place. It's a vital toot to get reliable information quickly."

- Patrick, Developer

### **CALL TODAY! 208-939-1956**

SEE HOW YOU CAN SAVE TIME, BECOME MORE EFFICIENT, RESEARCH MORE EFFECTIVELY, AND OUTSMART THE COMPETITION!